Announcing the new WIU GIS Council

When: 2-3 pm, Wednesday, March 2nd, 2016

Where: Mary Lou Kent Room, WIU Library

Who: All interested WIU Faculty, Staff and Graduate Students

What: This will be the first such meeting. It is anticipated that the Council will meet quarterly and discuss campus-wide GIS issues such as software, data, and research applications.

Meeting Agenda

- Introductions
- Mission
- Software (ESRI Site License), other campus and Departmental Resources
- Data establish a WIU clearinghouse?
- Discussion standardization of GIS Curriculum campus-wide

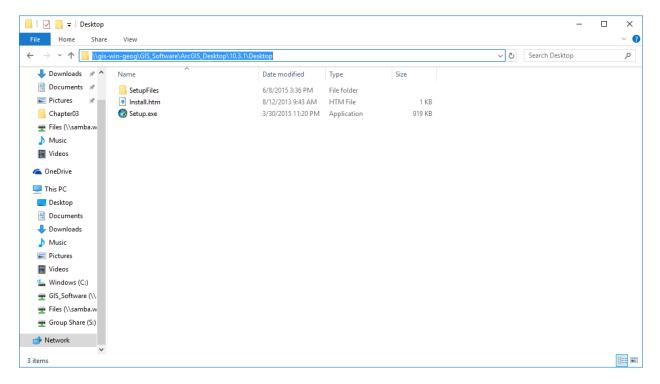
Questions? Contact:

Chad Sperry
Director, GIS Center, Department of Geography
ce-sperry@wiu.edu

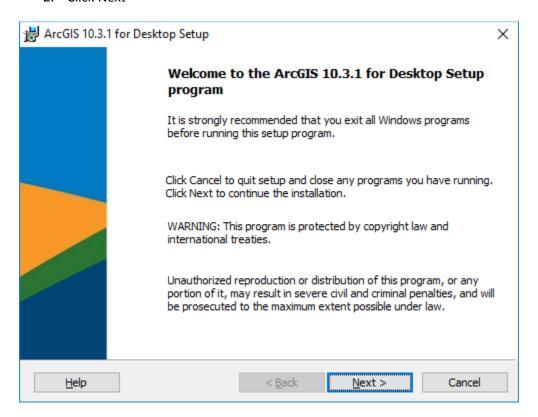
ArcGIS 10.3.1 Installation Manual

Unless you have ArcGIS 10.1 or older, you do NOT need to uninstall prior to installation

1. Go to \\gis-win-geog\GIS Software\ArcGIS Desktop\10.3.1\Desktop and double click Setup.exe



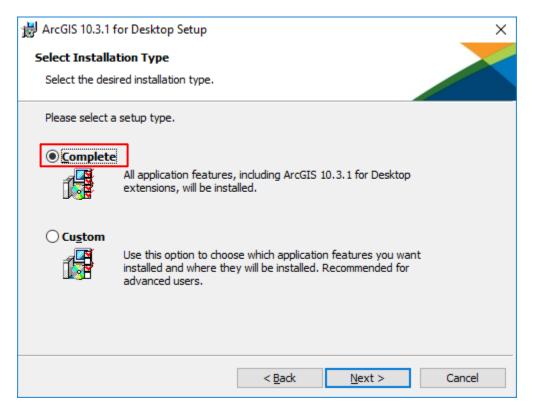
2. Click Next



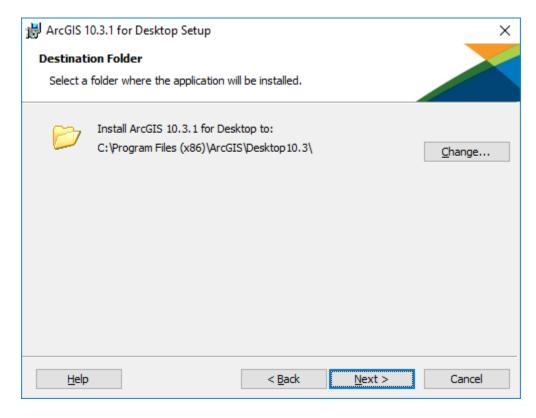
3. Select Accept and click Next



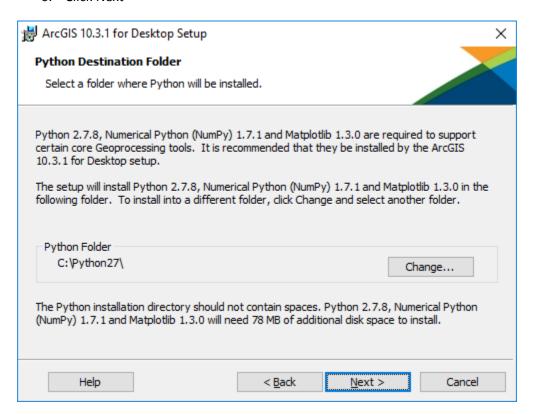
4. Select Complete and click Next



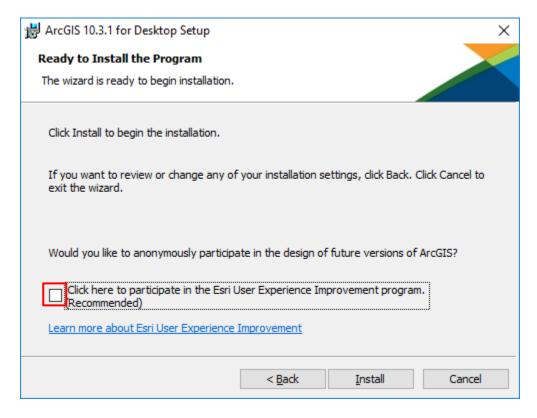
5. Click Next



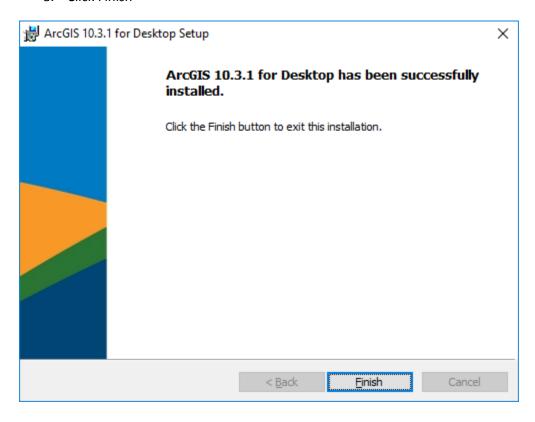
6. Click Next



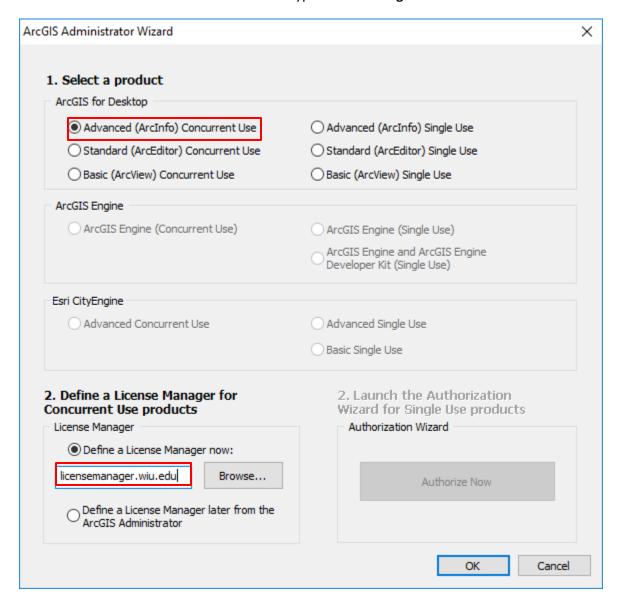
7. Uncheck the box and Click Next



8. Click Finish

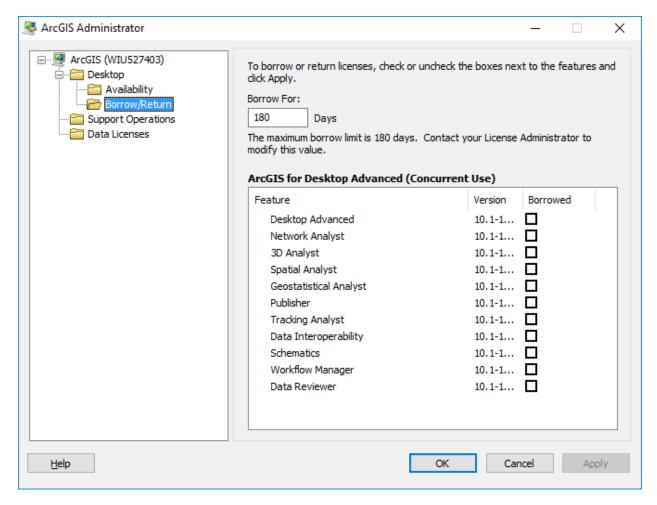


9. Select Advanced Concurrent Use and type licensemanager.wiu.edu then click OK



If you would like to use ArcGIS off campus, there are two ways to obtain a license.

For WIU laptops, please go to ArcGIS Administrator. Under Borrow/Return lab, please check desired program and click OK. Please note that this process can be done when the computer is connected to WIU network (on campus).



For Non-WIU laptops, a single license key is required. Please contact Keisuke Nozaki for more information.

Notes:

ArcInfo Workstation is not included in 10.3.1. Install ArcInfo Workstation 10 from \gis-wingeog\GIS_Software\ArcGIS_Desktop\10\Workstation if necessary.

If you have other questions, please contact <u>Keisuke Nozaki</u>, GIS Specialist, WIU GIS Center. This manual was prepared in March, 2016.



ILGISA REGIONAL MEETING: Western Illinois University University Union - Heritage Room: 1 University Circle, Macomb, IL 61455

March 23rd, 2016

AGENDA

9:00 - 9:30 AM Registration/Check-in and Networking

9:30 - 9:45 AM Welcome and what is ILGISA?

ILGISA Board member

9:45 – 10:45 AM WIU GIS Center Showcase

Chad Sperry, WIU GIS Center

Lightning Talks

Brendan Wallace - Limited sample size interpolation and its application to wind energy

Nicholas Delfino -Spatial analysis of enhanced precipitation co-located with wind farms in Illinois

Alex Adams - Analysis of low-level vertical wind shear climatology in Illinois

Keisuke Nozaki – DineSmart Web Map for McDonough County Health Department

GeoMentor Program, Sponsored by AAG and ESRI

Jon Adams, WIU Graduate Student

10:45 - 11:00 AM Break

11:00 – 12:00 ArcGIS Online at Illinois IDOT

Jim Conlon, IDOT

Solid Waste Collection Routing with ArcGIS Analyst

Jon Hodel, Cloudpoint Geographics

12:15 – 1:15 PM Networking Lunch

1:15 – 2:15PM Embedding GIS in Mission Critical Land Records Systems

Matt Bryant, DEVNET Inc

2:15 - 2:30 PM Break

2:30 – 3:30 PM Morgan County Online

Shawn Artis, Morgan County GIS

Statewide Terrorism & Intelligence Center GIS Applications

Nick Gray, Statewide Terrorism & Intelligence Center

3:30 – 3:45 PM Closing remarks by ILGISA Board Member

ILGISA reserves the right to modify the agenda and/or speakers, cancel the meeting due to low enrollment, or to close registration if full. If you have any questions regarding this meeting, cancellations, or refunds, please contact ILGISA at 630-942-6584 or contact @ilgisa.org